KEY PLAN DIRECTIONS

Create a strong, vibrant Village

- More housing close to shops and amenities
- Village-scale design
- Improved public realm
- Places to meet and connect

Improvements to the Cordova Bay-Fowler-Sayward corridor

- Safe and convenient pedestrian crossings
- Tame traffic
- Sidewalks on both sides in Village
- Define gateways

Strengthen beach accesses

- Improve beach access points
- Add amenities to build sense of place
- Adopt a wayfinding program

More diversity in housing choice

- More ground-oriented housing options
- Encourage affordable housing opportunities
- Mix of housing at Trio site

Maintain special character

- Two-storey streetwall along Cordova Bay Road
- Maintain larger lot sizes
- Street design that favours treed boulevards
- Protect natural areas and trees
- Maintain rural character of Lochside Trail

Honour First Nations

- Acknowledge Indigenous history
- Collaborate to protect cultural sites and resources
- Build relationships and open dialogue
- Move toward a future of reconciliation



saanich.ca/cordova


planning@saanich.ca

250-475-5471

Please contact us if you would like a paper copy of the survey mailed to you.

Your feedback on the Draft Plan is important. Survey results and community feedback will be used to revise the Draft Plan. The revised Draft Plan and a summary of public input will then be presented to Saanich Council for consideration for adoption. As part of the adoption process, there will be further opportunities for public comment.













IN-PERSON OPEN HOUSES

In keeping with COVID-19 protocols, in-person Open Houses will be held:

GREEK ORTHODOX CHURCH HALL 4648 Elk Lake Drive, Saanich

Tuesday, October 6 10 am to 8 pm Wednesday, October 7 10 am to 8 pm Thursday, October 8 10 am to 8 pm

Please check saanich.ca/cordova for information on how to register and safely attend an in-person session.

DRAFT CORDOVA BAY LOCAL AREA PLAN

With your input, a Draft Plan has been developed to manage land use and guide change in Cordova Bay over the next 20 to 30 years.

The draft Cordova Bay Local Area Plan seeks to maintain the unique seaside character of Cordova Bay while providing opportunity for modest growth and a wider range of housing types and sizes. The plan intends to strengthen the Village as the centre of the community.

Improvements to the public realm and better mobility connections will encourage walking and improve the ability to navigate to key public spaces and natural areas. This Draft Plan seeks to provide a roadmap for these changes while welcoming and strengthening connections to its Indigenous past.

IN-PERSON OPEN HOUSES ARE **NOW SCHEDULED!**



WHAT DOES THE PLAN ADDRESS?

LEARN MORE AND LET US KNOW YOUR THOUGHTS!

VIRTUAL

saanich.ca/cordova

- View the Virtual Open House
- Read the Draft Plan
- Take the Survey
- Have a phone meeting with a planner

Environment and

Sustainability

Land Use



Village

Plan



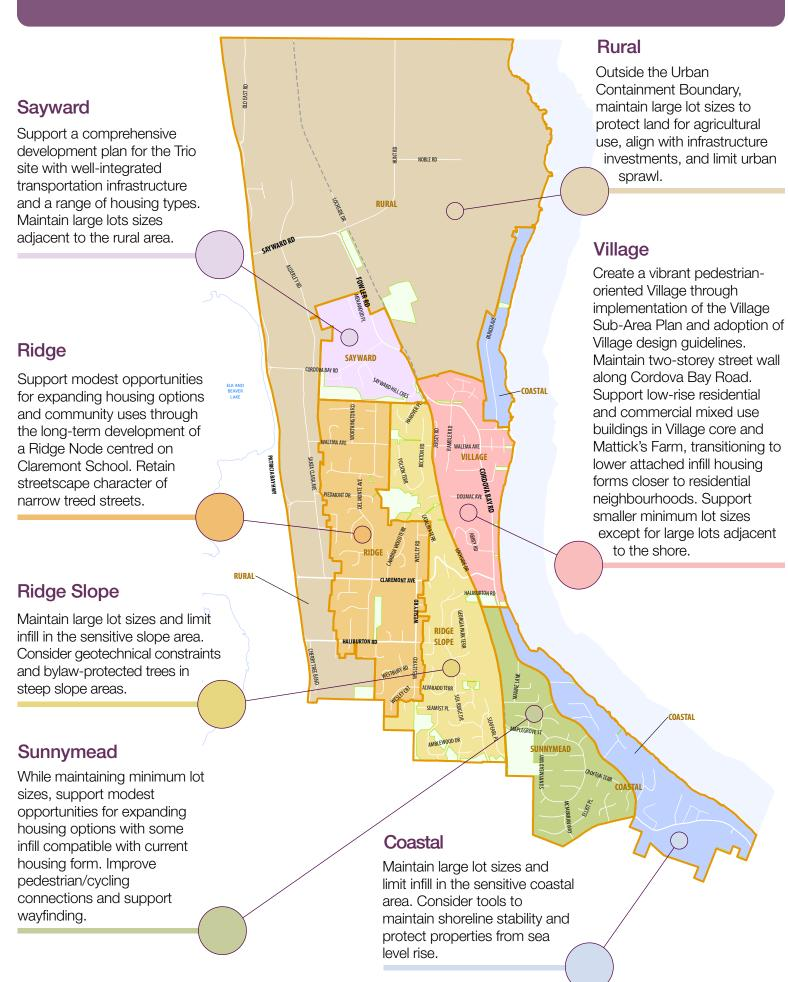


Parks and Trails



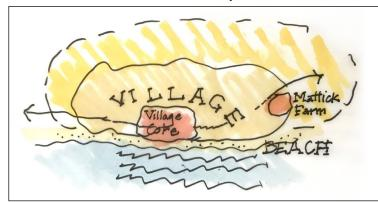
Economic Vibrancy

NEIGHBOURHOOD SUB-AREAS



A PLAN FOR THE VILLAGE

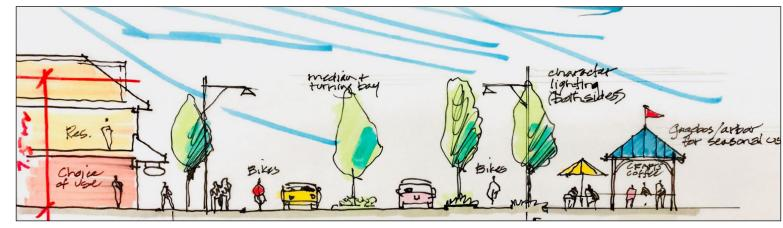
Village Boundary Concept based on walking distances and access to community amenities



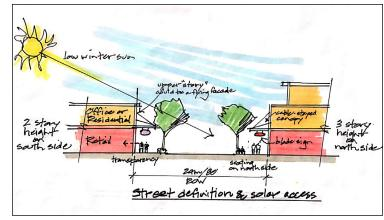
Expanding Housing Choice to suit a range of community needs



A Redesigned Cordova Bay Road that includes generous space for pedestrians, bike lanes and treed boulevards



New Guidelines for Building and Site Design to ensure a high quality of design and positive fit



Enhanced Beach Accesses that reflect each location's unique character

