



**LEGEND** 

Registered Archeological

Study Area



Saanich Park Boundaries




Proposed Re-alignment of Colquitz River




Existing Saanich Trails Retained



Proposed Multi-Use Community Trail 3-5 M wide, Asphalt or Compacted



Proposed Rustic Trails 1-2 M wide, Compacted Gravel



Proposed Neighbourhood Trails 2 -3 M wide, Compacted Gravel Surface




Existing Sign/Trail Marker



Proposed Sign (Interpretive and Directional)



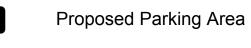
Proposed Amenity
Picnic Table, Bench or Viewing



Existing Amenity (Bench/ Viewing Opportunity



Managed Drainage Field/ Migratory Bird Habitat/ Beggarticks Management






**Neighbourhood Connections** 

## **KEY**

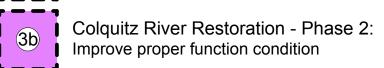
Proposed ALR (including Existing ALR Land) = approximately 23.0 Hectares



Recovering Wetland



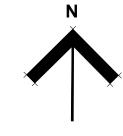
Colquitz River Restoration - Phase 1: Improve proper function condition



Garry Oak Ecosystem: Maintain and restore ecosystem



Garry Oak Transition Restoration Area: Maintain and restore ecosystem



Scale 1:2500

October 23, 2013



PLAN



